New Interchange at Trappers Loop Rd and I-84 to replace 1/2 interchange



Project ID: 2015023

Improvement Type: New Interchange

Total Length: 0 miles **Long-Range Plan Phase:**

Description:

New interchange at Trappers Loop Rd to replace

1/2 interchange

Need:





Estimated Cost (2014 dollars)

Phase 1: Phase 2: Phase 3: Unfunded:

\$38,000,000 \$38,000,000

Prioritization

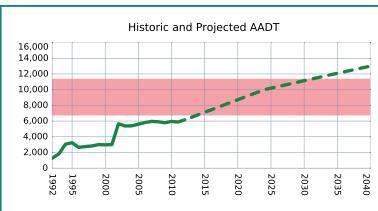
Upgrade Interchange

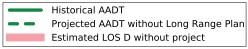
Total:

AADT: 0/20 **Total Score Vehicle Hours Saved:** 0/30 0.0/100 Benefit/Cost: 0/25 Safety Index: 0.0/25 Safety

ocation.

Crash Rate (3-year Historic): 1.66 **Average Crash Rate:** 0.75 0.0 **Severe Crash Rate: Average Severe Crash Rate:** 3.5





Functional Class: Major Collector 2013 Truck Traffic: 42.0%



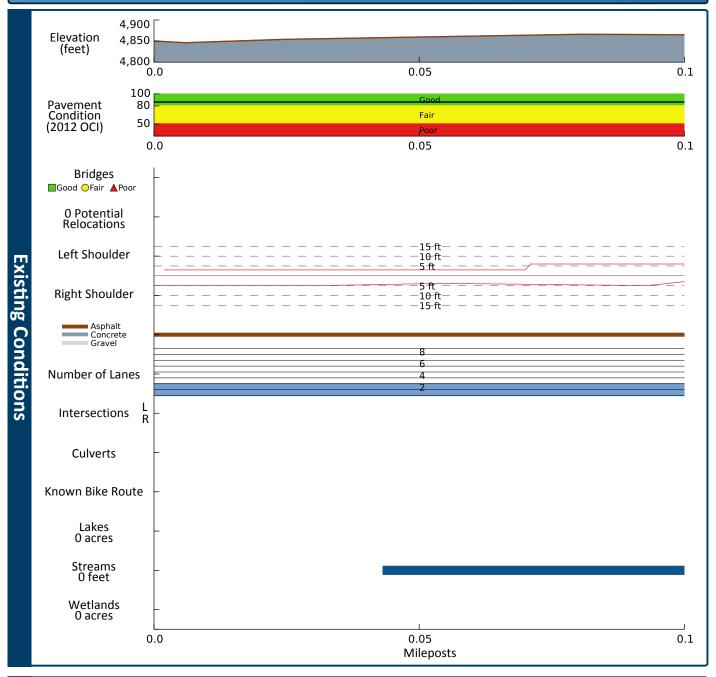
Archeological Sites: 0.0 acres **Environmenta** Archeological Surveyed: 1.0 acres Archeological Not Surveyed: 9.1 acres Paleontological Sensitivity: 0.0 acres

Rare Plants: 0.0 acres Wildlife Conservation Species: 30.4 acres

See next page and UPEL report for more information



page 2



Comments

Concerned with potential impacts to the Weber River and Strawberry Creek. Strawberry Creek is an extremely important tributary for fluvial Bonneville cutthroat trout which move from the Weber River into Strawberry Creek to spawn. Fish passage will be provided in the existing UDOT culvert under 1-84 in 2015. Any additional creek crossings should also facilitate fish passage. UDWR requests early collaboration with UDOT on the design of this project to minimize impacts and enhance Bonneville Cutthroat Trout and Strawberry Creek habitats. A new interchange in this area could affect the Weber River depending upon the size of the

interchange, entrance and exit ramps, etc.